## First Coast TIM Meeting Tuesday, January 18, 2011

## **Meeting Minutes**

The list of meeting attendees and the Meeting Agenda are attached to these meeting minutes.

- Donna Danson welcomed everyone and thanked the North Florida
   Transportation Planning Organization for allowing us to use their building for the meeting.
- o Donna asked the team members in attendance to introduce themselves.
- o Donna stated the purpose for these meetings is to discuss the things that have happened over the last couple of months and see if there is anyway we can improve and help each other.
- o Meeting minutes from the November TIM meeting were approved.
- o Mike Goldman gave the construction update.
  - Mike thanked Captain Gaston for a productive November TIM meeting.
  - Mike stated that he welcomes feedback, particularly from law enforcement as he goes through the list of construction projects.
  - I-10/I-95 interchange work is practically complete except for some minor painting projects.
  - The contractor on the slab replacement project on I-10 between Lane Avenue and Stockton Street has made an effort to smooth out the work in response to consumer complaints. Grinding will be done on entire project once work on eastbound lanes is complete. Work on westbound lanes is expected to begin this spring.
  - I-295 project at Collins Rd will start around February 20. A
    preconstruction meeting was held last week. Superior is the
    contractor; they are still working on the MOT plan. Michael Dubois
    added that increased enforcement in the area would begin this
    Friday.
  - Hart Bridge project is in final stages and will be completed in February or March. A similar project on the Matthews Bridge project to follow, but no reverse lanes will be used on Matthews Bridge project. Project will be bid in May.
  - o I-95/I-10

- Michael Dubois of FHP asked when the speed limit would be raised from 45 mph to 55 mph. Pete Vega stated that he would contact Dubois once he got a definitive answer.
- Pete added that signs would be redone at the interchange.
- Mike stated that the project is to be completed in February 2011.
- Kenton Brown mentioned that various environmental problems were encountered with Superior on other projects. Mike said he would look into the work they will be doing on Collins Road since there are environment issues in the project.
- o Overland Bridge
  - Mike stated that there is a public meeting scheduled next week.
  - Pete mentioned he would like a few members of this TIM team to work with them on the design of the ITS portion of the project since it is quite complex.
- Craig Carnes asked if Mike Goldman would send a copy of his construction update to Donna after the meeting so that it could be included in the minutes.
- o Ed Ward gave the Emergency operations update.
  - RDSTF (Regional Domestic Security Task Force) meeting last week.
  - State working group will be meeting in St Augustine the first week of February. He will attend the critical infrastructure side and will report to the group any information relevant to the group.
  - Florida Emergency Preparedness Association annual meeting is in Orlando next week and the invitation is still open for all who would like to attend.
  - Pete noticed that other districts have had to close interstates due to wildfires and suggested that we be prepared for a similar event although it is unlikely due to the recent rain.
- o Pete Vega gave the ITS Update.
  - Pete mentioned several NFTPO projects that will help law enforcement and fire rescue agencies.
    - Don Fullerton intends to have cameras installed on SR 13 from San Marco to the Julington Creek Bridge
    - Cameras will soon be installed on:
      - Atlantic Blvd from San Pablo inward
      - Beach Blvd, access to images expected this summer
    - Clay County, SR 21, signs are under testing
    - US 17 project from Collins Rd to Creighton Rd has been started

- Philips Hwy has been under protest but lawyers are now handing it over to FDOT. It is a critical project that spans from Emerson St. to I-295.
- Baymeadows Road cameras and upgraded controllers will be added from SR 13 to SR 9A. Should be complete by this summer.
- US 1 in St Augustine from SR 16 to Old Moultrie. Project will add cameras and upgraded cabinets, hopefully by this summer.
- RWIS (Road Weather Information System) on bridges, due to better pricing, it is expected to have devices on about 20 bridges from SR 200 in Nassau County down to SR 206 in St Johns County. These devices will help in determining whether to open or close a bridge during weather events. A team has been set up to create standard operating procedures based on the RWIS data.
- NFTPO gave \$1.25 million to be used on detector devices on arterial roadways. The money will be spent on Bluetooth technology that works by reading data from other Bluetooth devices in the area, such as cell phones, laptops and in vehicle systems.
- SR 21 project. Pete emphasized the goal is to get Clay County Sheriff's Office on network so images can be shared.
- CCTVs will be installed on SR 200 from I-95 to Fernandina Beach
- NFTPO contributed approximately \$1.2 million for ADMS projects. These are expected to be placed at Atlantic, San Pablo, Beach Blvd and some on the Westside
- Phase 7 on the northeast quadrant of SR 9A is expected to break ground within the next 60 days.
- Phase 8 is on the northwest quadrant of I-295 and will install signs, detectors, RWIS and cameras along the road.
- Phase 9 at the southeast quadrant of SR 9A is at 60% submittals.
   Coordination has taken place with Town Center and UNF.
   Additionally, the project will install 2 signs and at least 2 cameras on JTB.
- 511 signs have been placed along interstates around Jacksonville.
   Pete encouraged attendees to use the system and to encourage others to use the system as well since it is constantly improving.
- Road Ranger signs will be placed soon. Waiting on sponsorship. May extend program to St Johns County, Nassau and Baker, as well as expanding the hours.
- SmartPhone application for Road Rangers will likely be unveiled in February.
- The RTMC is still in the work program. The design is complete and a bid date has been set.

- o Greg Gaylord gave the Road Ranger update.
  - The first major sponsorship is expected to be finalized next week with at least two more by the end of next month.
  - o Met with 6 sponsors last week and 3 are definitely on board
  - o There have been no RISC events since the last meeting
  - Restated the excitement about the Smart Phone application and how helpful it will be for everyone involved
  - Greg asked everyone to please call the TMC if they see someone on the road that needs help from the Road Rangers.
  - Michael Dubois asked if the amount of fuel given to consumers through the Road Rangers is regulated. Greg stated that the TMC controls how many times a vehicle can get fuel.
  - Greg stated that there is still confusion about the purpose of Safety Tows. He asked if anyone heard remarks about the topic, please clarify the purpose of the program is to move people out of an unsafe zone into a safer zone. It does not interfere with towing companies
  - Donna added that the Road Rangers worked extra hours on the day before Thanksgiving and also the Sunday after Thanksgiving. It was very successful.
  - Pete added in regards to the Road Rangers Smart Phone application, perhaps CEI contractors could eventually have something similar so the TMC would know the lane closure status in real time as opposed to receiving the JTA updates that are helpful, but not in real time.

## o Incident Debrief

- Kenton Brown mentioned an incident of an overturned timber truck on US 17/Main Street North, near Yellow Bluff Rd. Some safety issues arose on scene with varying opinions on the best way to settle the matter. It has been addressed with the appropriate persons.
- o Craig Carnes presented the Performance Measures data in a PowerPoint presentation.
  - Craig explained FHP data for December was invalid due to a mistake in data calculation or entry, so for this reason, no response data was displayed for FHP in December.
  - Craig pointed out the response times for maintenance were higher than other agencies, yet it still seemed reasonable due to the nature of their work.
  - A review of the annual performance measures data for 2010 revealed the travel lanes were being cleared quicker as the year

progressed, yet the total incident clearance times increased which shows that much time is spent in the shoulder of the road. The average incident clearance time is still significantly less than 90 minutes.

- Crash on November 22.
  - Jack-knifed semi. Response times were somewhat long because it was a very severe accident with construction nearby so it was difficult to reach quickly.
  - Keith Gaston stated there is a difference in the time the assigned trooper arrives at an incident and the time the first trooper arrives. This may create a slightly different picture in SunGuide than what really happened. They will research whether this data could be implemented into CAD and by extension into SunGuide.
- o Crash on December 29
  - FHP arrived at 13:22 per the FHP report. The event will be audited in SunGuide
  - Pete stated that the purpose of the Performances Measures is to help everyone involved in incident management to improve response time. Also added this District has some of the best numbers in the state. He explained this data could also be used to show the need for the RTMC since it would drastically reduce response times.

## o Announcements – Donna Danson

- Free ITS Florida calendars on the table available if anyone would like a copy.
- The Road Ranger responder survey will come out soon and may be available online.
- o The Local Open Roads Policy is to be updated this year.
- Asked everyone to refer to the sheet with the list of meeting dates and mark them on their calendar so they are able to attend.
- Accolades given to FHP for their safety campaign in December. There was a decline in traffic related fatalities in 2010 by 5%. Keith Gaston stated all counties in the region had a decrease except for Nassau County due to fatalities on US 1. Recommended attention be given to that area by FDOT ITS and other relevant agencies to reduce the danger in the area. Pete said he would contact the Traffic Studies Department about the matter.
- Kenton announced all Team members are invited to a training session in fuel spill clean up on Thursday at 10 AM. Pete recommended that DBi and Jorgenson attend.
- Keith Gaston asked if movement through the interchange at I-10/I-95 would be made clearer? Pete stated per Don Fullerton, pavement markings and new signage has been proposed.

- Donna mentioned there was an incident on I-10 this morning and it appeared one agency closed a lane unnecessarily. She asked everyone involved in incident management please make it a goal to close the least amount of lanes as possible.
- o Meeting Adjourned
- o The next TIM meeting is scheduled for March 15, 2011



## FIRST COAST TRAFFIC INCIDENT MANAGEMENT TEAM AGENDA

## **JANUARY 18, 2011**

WELCOME Team Members

INTRODUCTION/GREETINGS Team Members

PURPOSE Donna Danson

MINUTES – NOVEMBER 2010 APPROVAL Team Members

CONSTRUCTION PROJECT UPDATE

Mike Goldman

EMERGENCY OPERATIONS UPDATE Ed Ward

ITS UPDATE

ITS PROJECTS
 511/TMC
 Peter Vega/
 Sean Wilcox

ROAD RANGER UPDATE Greg Gaylord

INCIDENT DEBRIEF - (List attached)
• PERFORMANCE MEASURES

Team Members
Craig Carnes

## **ANNOUNCEMENTS**

Donna Danson

- UPCOMING ROAD RANGER SURVEY
- FIRST COAST LOCAL OPEN ROADS POLICY
- 2011 TRAFFIC INCIDENT MANAGEMENT TEAM MEETINGS
- TRAFFIC FATALITY DECLINE

## TRAINING

FLORIDA DEPT OF ENVIRONMENTAL PROTECTION
 JANUARY 20<sup>TH</sup> -10:00 AM
 7825 BAYMEADOWS WAY

CONCERNS Team Members

## MEETING ADJOURNED

MISSION: The Florida Department of Transportation District 2 Traffic Incident Management Teams through partnering efforts strive to continuously reduce

incident scene clearance times to deter congestion and improve safety. The Teams' objective is to exceed the Open Roads Policy thus ensuring mobility,

economic prosperity, and quality of life.

VISION: Through cooperation, communication and training the Teams intend to reduce incident scene clearance times by 10% each year through 2015.

NEXT MEETING: MARCH 15, 2011

## TAREOMERS AND STANDARD STANDAR REPORT OF STREET AND S

## FIRST COAST TRAFFIC INCIDENT MANAGEMENT

FDOT URBAN OFFICE TRAINING CENTER - 2198 EDISON AVENUE

904-360-5400

JANUARY 18, 2011 MARCH 15, 2011

MAY 17, 2011

JULY 19, 2011

SEPTEMBER 20, 2011

NOVEMBER 15, 2011

# ALACHUA TRANFIC INCIDENT MANAGEMENT

## ころが介るこ

FDOT GAINESVILLE OPERATIONS OFFICE – 5301 N.E. 39<sup>TH</sup> AVE

352-381-4300

FEBRUARY 9, 2011

APRIL 13, 2011

JUNE 8, 2011

AUGUST 10, 2011

OCTOBER 12, 2011

DECEMBER 14, 2011





Event #: 57490	Event Type:	Crash		Report Date:	11/22/2010 15:12:45		
Status:	Closed	County:	Duval	Organization:	FDOT TMC		
Last Status Time:	11/22/2010 19:41:24 269	Road: Location:	I-10 WB Chaffee Rd	Notifier	FHP		
Duration (mnt):				Agency:			
First Notified:	11/22/2010 15:12:45			Notifier	Dispatcher, FHP		
Confirmed:	11/22/2010 15:15:33			Contact:			
First Closed:	11/22/2010 19:41:24	Rollover:	False	Conditions:	Dry, Clear, Daylight		
Secondary to:		Fire:	False	CCTV ID:			
FHP Incident Number:	048097	HAZMAT:	False	CCTV Preset:			

Injury: Contacts:

Involved Vehicles

Involved Vehicles		
Date	Type '	Description
11/22/2010 15:12:45	ATIS SEVERITY	minor
11/22/2010 15:12:45	OWNER	dking
11/22/2010 15:12:45	EVENT TYPE	Crash
11/22/2010 15:12:45	TMC NOTIFIED	FHP
11/22/2010 15:12:45	STATUS	Unconfirmed
11/22/2010 15:12:52	NOTIFIED	D2 Road Rangers: 201
11/22/2010 15:13:06	COMMENT	(Operator) overturned semi
11/22/2010 15:14:19	LOCATION	Duval on I-10 Westbound, At Chaffee Rd
11/22/2010 15:15:33	STATUS	Active
11/22/2010 15:16:33	EMAIL	:Crash::Duval I-10 Westbound at Exit 351 Chaffee Rd:No lanes
		blocked.:: TMC Operations
11/22/2010 15:16:34	PUBLISH	Crash in Duval county, going Westbound on I-10 at Chaffee Rd with
property are necessary planning a planning and the control of the		Last updated 11/22/2010 15:16:18
11/22/2010 15:21:13	BLOCKAGE	2 Right Lanes (of 3 Lanes) Blocked, Right Shoulder Blocked
11/22/2010 15:21:13	BLOCKAGE	No lanes blocked.
11/22/2010 15:22:13	ATIS SEVERITY	major
11/22/2010 15:22:56	PUBLISH	Crash in Duval county, going Westbound on I-10 at Chaffee Rd with 2
		Right lanes blocked Last updated 11/22/2010 15:22:40
#122/2010	EMAIL	Crash: Duval i-10 Westbound at Exit 351 Chaffee Rd 2 Right Lanes (of
		3 Lanes) Blocked, Right Shoulder Blocked: TMC Operations
11/22/2010 15:25:05	TMC NOTIFIED	FDOT Maintenance
11/22/2010 15:35:48	SECONDARY	57491
11/22/2010 15:46:30	FIRST ARRIVED	FHP
11/22/2010 15:52:09	LOCATION	Duval on I-10 Westbound, Ramp To Chaffee Rd
11/22/2010 15:53:54	BLOCKAGE	1 Right Lane (of 2 Lanes) Blocked, Exit Ramp Blocked, Right Shoulder
		Blocked
	EMAIL	:Crash::Duval I-10 Westbound rampTo Exit 351 Chatfee Rd:1 Right
		Lane (of 2 Lanes) Blocked, Exit Ramp Blocked, Right Shoulder
44 (00 (0040 45 54 65	DUDUOU	Blocked:: TMC Operations
11/22/2010 15:54:35	PUBLISH	Crash in Duval county, going Westbound on I-10 rampTo Chaffee Rd
		with Off-ramp closed Right lane blocked Last updated 11/22/2010
44/00/0040 45 54 47	ADDIVED.	15:54:10
11/22/2010 15:54:47	ARRIVED	D2 Road Rangers: 201
11/22/2010 15:54:58	ACTIVITY	D2 Road Rangers: 201 MOT
11/22/2010 16:32:20	FIRST ARRIVED	Fire Department
11/22/2010 16:34:59	FIRST ARRIVED	Emergency Medical (EMS)





1/22/2010 16.35.02   IRSJ AIRNUSD   JSC   PUNCK   STATE   PUNCK   PU	Date	Туре	Description
Tuber   Tube	11/22/2010 16:35:02	FIRST ARRIVED	JSO
11/22/2010 17:01:28   PUBLISH	valuation and an advantage and an advantage and an advantage and a second		
With Off-ramp closed Right lane blocked Last updated 11/22/2010 15:65:26			Lane (of 2 Lanes) Blocked, Exit Ramp Blocked, Right Shoulder Blocked: TMC Operations
11/22/2010 17:04:20   PUBLISH	11/22/2010 17:01:26	PUBLISH	
11/22/2010 17:04:20   PUBLISH			
11/22/2010 17:08:00   PUBLISH   Crash in Dual county, going Westbound on I-10 rampTo Chaffee Rd with Off-ramp losed Right Island 17:22/2010 17:08:24   EMAIL   Crash in Dual county, going Westbound on I-10 rampTo Chaffee Rd with Off-ramp closed Right Iane blocked Last updated 11/22/2010 16:56:26   Crash in Dual county, going Westbound on I-10 rampTo Chaffee Rd with Off-ramp closed Right Iane blocked Last updated 11/22/2010 17:08:27   PUBLISH   Crash in Dual county, going Westbound on I-10 rampTo Chaffee Rd with Off-ramp closed Right Iane blocked Last updated 11/22/2010 16:56:28   Crash in Dual county, going Westbound on I-10 rampTo Chaffee Rd with Off-ramp closed Right Iane blocked Last updated 11/22/2010 16:56:28   Crash in Dual county, going Westbound on I-10 rampTo Chaffee Rd with Off-ramp closed Right Iane blocked Last updated 11/22/2010 16:56:28   Crash in Dual county, going Westbound on I-10 rampTo Chaffee Rd with Off-ramp closed Right Iane blocked Last updated 11/22/2010 16:56:26   Crash in Dual county, going Westbound on I-10 rampTo Chaffee Rd with Off-ramp closed Right Iane blocked Last updated 11/22/2010 16:56:26   Crash in Dual county, going Westbound on I-10 rampTo Chaffee Rd with Off-ramp closed Right Iane blocked Last updated 11/22/2010 16:56:26   Crash in Dual county, going Westbound on I-10 rampTo Chaffee Rd with Off-ramp closed Right Iane blocked Last updated 11/22/2010 16:56:26   Crash in Dual county, going Westbound on I-10 rampTo Chaffee Rd with Off-ramp closed Right Iane blocked Last updated 11/22/2010 16:56:26   Crash in Dual county, going Westbound on I-10 rampTo Chaffee Rd with Off-ramp closed Right Iane blocked Last updated 11/22/2010 16:56:26   Crash in Dual county, going Westbound on I-10 rampTo Chaffee Rd with Off-ramp closed Right Iane blocked Last updated 11/22/2010 16:56:26   Crash in Dual county, going Westbound on I-10 rampTo Chaffee Rd with Off-ramp closed Right Iane blocked Last updated 11/22/2010 16:56:26   Crash in Dual county, going Westbound on I-10 rampTo Chaffee Rd With			Crash: Duval I-10 Westbound rampTo Exit 351 Chaffine Rd: 1 Right Lane (of 2 Lanes) Blocked. Exit Ramp Blocked. Right Shoulder Blocked.: TMC Operations Crash in Duval county, going Westbound on I-10 rampTo Chaffee Rd with Off-ramp closed Right lane blocked Last updated 11/22/2010
Lane (6/21 Lines)   Bocked   EXX Ramp   Bock			
With Off-ramp closed Right Iane blocked Last updated 11/22/2010 16:56:26   Image: Talwal 1-10 Westpound ramp Tq Ext 30:1 Chaffee Rd: Tithh Lane (v2 Laines) Brocked. Two Israulder Hooked. TMC Topersons.   Image: Talwal 1-10 Westpound ramp Tq Ext 30:1 Chaffee Rd: Tithh Lane (v2 Laines) Brocked. Two Israulder Hooked. TMC Topersons.   Image: Two Israulder Is			Lane (of 2 Lanes) Blocked, Exit Ramp Blocked, Right Shoulder Blocked: TMC Operations
16:56:28   Crash Duval I-10 Westbound rampTo Ext 351 Chaffee Rd 1 Right   Lane (of 21 tanis) Biocked. Ext 751 Chaffee Rd 1 Right   Lane (of 21 tanis) Biocked. Ext 751 Chaffee Rd 1 Right   Lane (of 21 tanis) Biocked. Ext 751 Chaffee Rd with Off-ramp closed Right lane blocked Last updated 11/22/2010   16:56:26   Crash in Duval county, going Westbound on I-10 rampTo Chaffee Rd with Off-ramp closed Right lane blocked Last updated 11/22/2010   16:56:26   Crash in Duval county, going Westbound on I-10 rampTo Chaffee Rd with Off-ramp closed Right lane blocked Last updated 11/22/2010   17:08:55   PUBLISH   Crash in Duval county, going Westbound on I-10 rampTo Chaffee Rd with Off-ramp closed Right lane blocked Last updated 11/22/2010   16:56:26   Crash in Duval county, going Westbound on I-10 rampTo Chaffee Rd with Off-ramp closed Right lane blocked Last updated 11/22/2010   16:56:26   Crash in Duval county, going Westbound on I-10 rampTo Chaffee Rd with Off-ramp closed Right lane blocked Last updated 11/22/2010   16:56:26   Crash in Duval county, going Westbound on I-10 rampTo Chaffee Rd with Off-ramp closed Right lane blocked Last updated 11/22/2010   16:56:26   Crash in Duval county, going Westbound on I-10 rampTo Chaffee Rd with Off-ramp closed Right lane blocked Last updated 11/22/2010   16:56:26   Crash in Duval county, going Westbound on I-10 rampTo Chaffee Rd with Off-ramp closed Right lane blocked Last updated 11/22/2010   16:56:26   Crash in Duval county, going Westbound on I-10 rampTo Chaffee Rd with Off-ramp closed Right lane blocked Last updated 11/22/2010   16:56:26   Comment   Comm	11/22/2010 17:00:00	1 OBLIGIT	
Lane (of 2 Lanes) Blocked. Ext Ramp Blocked. Right Shoulder Blocked. TMC Operations   11/22/2010 17:08:27   PUBLISH   Crash in Duval county, going Westbound on I-10 rampTo Chaffee Rd with Off-ramp closed Right lane blocked Last updated 11/22/2010 16:56:28   Crash In Duval County, going Westbound rampTo Exit 351 Chaffee Rd 1 Right Lane (of 2 Lanes) Blocked. Exit Ramp Blocked. Right Shoulder Blocked. TMC Operations   PUBLISH   Crash in Duval county, going Westbound on I-10 rampTo Chaffee Rd with Off-ramp closed Right lane blocked Last updated 11/22/2010 16:56:28   Crash In Duval county, going Westbound on I-10 rampTo Chaffee Rd with Off-ramp closed Right lane blocked. Exit Ramp Blocked. Right Shoulder Blocked. TMC Operations   PUBLISH   Crash in Duval county, going Westbound on I-10 rampTo Chaffee Rd with Off-ramp closed Right lane blocked Last updated 11/22/2010 16:56:26   Crash In Duval county, going Westbound on I-10 rampTo Chaffee Rd with Off-ramp closed Right lane blocked Last updated 11/22/2010 16:56:26   Crash In Duval county, going Westbound on I-10 rampTo Chaffee Rd with Off-ramp closed Right lane blocked Last updated 11/22/2010 16:56:26   Crash In Duval county, going Westbound on I-10 rampTo Chaffee Rd with Off-ramp closed Right Shoulder Blocked. TMC Operations   PUBLISH   Crash In Duval county, going Westbound on I-10 rampTo Chaffee Rd with Off-ramp closed Right lane blocked Last updated 11/22/2010 17:22:29   OWNER   Indicated TMC Operations   Crash In Duval county, going Westbound on I-10 rampTo Chaffee Rd:1 Right Lane (of 2 Lanes) Blocked, Exit Ramp Blocked, Right Shoulder Blocked: TMC Operations   PUBLISH   Crash In Duval county, going Westbound on I-10 rampTo Chaffee Rd:1 Right Lane (of 2 Lanes) Blocked, Exit Ramp Blocked, Right Shoulder Blocked: TMC Operations   Crash In Duval county, going Westbound on I-10 rampTo Chaffee Rd:1 Right Lane (of 2 Lanes) Blocked, Exit Ramp Blocked Last updated 11/22/2010 17:22:29   Crash In Duval county, going Westbound on I-10 rampTo Chaffee Rd:1 Right Lane (of 2			
With Off-ramp closed Right lane blocked Last updated 11/22/2010 16:56:26   Crash in Duval L10 Westbound ramp To Exit 351 Chaffee Rd 1 Right Lane (of 2 Lanes) Blocked. Exit Ramp Blocked. Right Shoulder Blocked. TMC Operations   Duval country, going Westbound on I-10 rampTo Chaffee Rd with Off-ramp closed Right lane blocked Last updated 11/22/2010 16:56:26   Crash in Duval country, going Westbound on I-10 rampTo Chaffee Rd with Off-ramp closed Right lane blocked Last updated 11/22/2010 16:56:26   Crash in Duval country, going Westbound on I-10 rampTo Chaffee Rd with Off-ramp closed Right lane blocked Last updated 11/22/2010 17:09:47   PUBLISH   Crash in Duval country, going Westbound on I-10 rampTo Chaffee Rd with Off-ramp closed Right lane blocked Last updated 11/22/2010 16:56:26   Crash in Duval country, going Westbound on I-10 rampTo Chaffee Rd with Off-ramp closed Right lane blocked Last updated 11/22/2010 16:56:26   Crash in Duval country, going Westbound on I-10 rampTo Chaffee Rd with Off-ramp closed Right lane blocked Last updated 11/22/2010 16:56:26   Crash in Duval country, going Westbound on I-10 rampTo Chaffee Rd with Off-ramp closed Right lane blocked Last updated 11/22/2010 16:56:26   Crash in Duval country, going Westbound on I-10 rampTo Chaffee Rd with Off-ramp closed Right lane blocked Last updated 11/22/2010 16:56:26   Crash: Duval I-10 Westbound rampTo Exit 351 Chaffee Rd:1 Right Lane (of 2 Lanes) Blocked: TMC Operations   Crash: Duval I-10 Westbound rampTo Exit 351 Chaffee Rd:1 Right Lane (of 2 Lanes) Blocked: TMC Operations   Crash: Duval I-10 Westbound rampTo Exit 351 Chaffee Rd:1 Right Lane (of 2 Lanes) Blocked: TMC Operations   Crash: Duval I-10 Westbound rampTo Exit 351 Chaffee Rd:1 Right Lane (of 2 Lanes) Blocked: TMC Operations   Crash: Duval I-10 Westbound rampTo Exit 351 Chaffee Rd:1 Right Lane (of 2 Lanes) Blocked: TMC Operations   Crash: Duval I-10 Westbound rampTo Exit 351 Chaffee Rd:1 Right Lane (of 2 Lanes) Blocked: TMC Operations   Crash: Duval I-10 Westbound rampTo Exit 351 Ch			Lane (of 2 Lanes) Blocked, Exit Ramp Blocked, Right Shoulder Blocked: TMC Operations
16:56:26   Crash Duval L10 Westbound rampTo Exit 351 Chaffee Rd:1 Right	11/22/2010 17:06:27	PUBLISH	
Lane (of 2 Lanes) Blocked, Exit Ramp Blocked, Right Shoulder Blocked TMG Operations  Crash in Duval county, going Westbound on I-10 rampTo Chaffee Rd with Off-ramp closed Right lane blocked Last updated 11/22/2010 16:56:26  11/22/2010 17:09:44 EMAIL Crash Duval I-10 Westbound rampTo Ext 351 Chaffee Rd. I Right Lane (of 2 Lanes) Blocked, Exit Ramp Blocked, Right Shoulder Blocked: TMC Operations  Crash in Duval county, going Westbound on I-10 rampTo Chaffee Rd with Off-ramp closed Right lane blocked Last updated 11/22/2010 16:56:26  11/22/2010 17:10:34 EMAIL Crash Duval I-10 Westbound rampTo Ext 351 Chaffee Rd. I Right Lane (of 2 Lanes) Blocked, Ext Ramp Blocked, Right Shoulder Blocked: TMC Operations  11/22/2010 17:10:37 PUBLISH Crash in Duval county, going Westbound on I-10 rampTo Chaffee Rd with Off-ramp closed Right lane blocked Last updated 11/22/2010 16:56:26  11/22/2010 17:17:45 OWNER 11/22/2010 17:18:24 COMMENT (Operation) 11/22/2010 17:23:31 EMAIL Crash: Duval I-10 Westbound rampTo Exit 351 Chaffee Rd: 1 Right Lane (of 2 Lanes) Blocked, Exit Ramp Blocked, Right Shoulder Blocked: TMC Operations  11/22/2010 17:23:34 PUBLISH Crash: Duval I-10 Westbound rampTo Exit 351 Chaffee Rd: 1 Right Lane (of 2 Lanes) Blocked, Exit Ramp Blocked, Right Shoulder Blocked: TMC Operations  11/22/2010 17:23:34 PUBLISH Crash in Dival county, going Westbound on I-10 rampTo Chaffee Rd with Off-ramp closed Right lane blocked Last updated 11/22/2010 17:22:29			
11/22/2010 17:09:44 EMAIL (Crash. Duval I-10 Westbound rampTo Exit 351 Chaffee Rd 1 Right Lane (of 2 Lanes) Blocked. Exit Ramp Blocked. Right Shoulder Blocked: TMC Operations  11/22/2010 17:09:47 PUBLISH Crash in Duval county, going Westbound on I-10 rampTo Chaffee Rd with Off-ramp closed Right lane blocked Last updated 11/22/2010 16:56:26  11/22/2010 17:10:34 EMAIL Crash. Duval I-10 Westbound rampTo Exit 351 Chaffee Rd:1 Right Lane (of 2 Lanes) Blocked. Exit Ramp Blocked. Right Shoulder Blocked: TMC Operations  11/22/2010 17:10:37 PUBLISH Crash in Duval county, going Westbound on I-10 rampTo Chaffee Rd with Off-ramp closed Right lane blocked Last updated 11/22/2010 16:56:26  11/22/2010 17:18:24 COMMENT (Operator) Sergent in charge - Joel Johnson jwilcox  11/22/2010 17:23:31 EMAIL :Crash::Duval I-10 Westbound rampTo Exit 351 Chaffee Rd:1 Right Lane (of 2 Lanes) Blocked, Exit Ramp Blocked, Right Shoulder Blocked:: TMC Operations  11/22/2010 17:23:34 PUBLISH Crash::Duval county, going Westbound on I-10 rampTo Chaffee Rd with Off-ramp closed Right Lane blocked Last updated 11/22/2010 17:23:39 PUBLISH Crash::Duval county, going Westbound on I-10 rampTo Chaffee Rd with Off-ramp closed Right Lane blocked Last updated 11/22/2010 17:23:29			Lane (of 2 Lanes) Blocked, Exit Ramp Blocked, Right Shoulder Blocked: TMC Operations Crash in Duval county, going Westbound on I-10 rampTo Chaffee Rd
Lane (of 2 Lanes) Blocked, Exit Ramp Blocked, Right Shoulder Blocked: TMC Operations  Crash in Duval county, going Westbound on I-10 rampTo Chaffee Rd with Off-ramp closed Right lane blocked Last updated 11/22/2010 16:56:26  Crash Duval I-10 Westbound rampTo Exit 351 Chaffee Rd:1 Right Lane (of 2 Lanes) Blocked, Exit Ramp Blocked, Right Shoulder Blocked: TMC Operations  Crash in Duval county, going Westbound on I-10 rampTo Chaffee Rd with Off-ramp closed Right lane blocked Last updated 11/22/2010 16:56:26  11/22/2010 17:17:45 OWNER 11/22/2010 17:18:24 COMMENT (Operator) Sergent in charge - Joel Johnson 11/22/2010 17:23:31 EMAIL  Crash:Duval I-10 Westbound rampTo Exit 351 Chaffee Rd:1 Right Lane (of 2 Lanes) Blocked, Exit Ramp Blocked, Right Shoulder Blocked: TMC Operations  Crash:Duval I-10 Westbound rampTo Exit 351 Chaffee Rd:1 Right Lane (of 2 Lanes) Blocked, Exit Ramp Blocked, Right Shoulder Blocked: TMC Operations  Crash in Duval county, going Westbound on I-10 rampTo Chaffee Rd with Off-ramp closed Right lane blocked Last updated 11/22/2010 17:22:29			
16:56:26  11/22/2010 17:10:34 EMAIL  16:56:26  11/22/2010 17:10:34 EMAIL  17:20:2010 17:10:37 PUBLISH  11/22/2010 17:17:45 OWNER  11/22/2010 17:18:24 COMMENT  11/22/2010 17:22:29 OWNER  11/22/2010 17:23:31 EMAIL  11/22/2010 17:23:34 PUBLISH			Lane (of 2.1 anes) Blocked, Ext Ramp Blocked, Right Shoulder Blocked:: TMC Operations Crash in Duval county, going Westbound on I-10 rampTo Chaffee Rd
11/22/2010 17:10:34 EMAIL Crash: Duval 1-10 Westbound rampTo Exit 351 Chaffee Rd:1 Right Lane (of 2 Lanes) Blocked, Exit Ramp Blocked, Right Shoulder Blocked: TMC Operations  11/22/2010 17:10:37 PUBLISH Crash in Duval county, going Westbound on I-10 rampTo Chaffee Rd with Off-ramp closed Right lane blocked Last updated 11/22/2010 16:56:26  11/22/2010 17:18:24 COMMENT (Operator) Sergent in charge - Joel Johnson 11/22/2010 17:22:29 OWNER jwilcox  11/22/2010 17:23:31 EMAIL :Crash::Duval I-10 Westbound rampTo Exit 351 Chaffee Rd:1 Right Lane (of 2 Lanes) Blocked, Exit Ramp Blocked, Right Shoulder Blocked:: TMC Operations  11/22/2010 17:23:34 PUBLISH Crash in Duval county, going Westbound on I-10 rampTo Chaffee Rd with Off-ramp closed Right lane blocked Last updated 11/22/2010 17:22:29			· · · · · · · · · · · · · · · · · · ·
11/22/2010 17:17:45 OWNER dking 11/22/2010 17:18:24 COMMENT (Operator) Sergent in charge - Joel Johnson 11/22/2010 17:22:29 OWNER jwilcox 11/22/2010 17:23:31 EMAIL :Crash::Duval I-10 Westbound rampTo Exit 351 Chaffee Rd:1 Right Lane (of 2 Lanes) Blocked, Exit Ramp Blocked, Right Shoulder Blocked:: TMC Operations 11/22/2010 17:23:34 PUBLISH Crash in Duval county, going Westbound on I-10 rampTo Chaffee Rd with Off-ramp closed Right lane blocked Last updated 11/22/2010 17:22:29			Grash Duval I-10 Westbound ramp To Exit 351 Chaffee Rd:1 Right Lane (of 2 Lanes) Blocked, Exit Ramp Blocked, Right Shoulder Blocked: TMC Operations Crash in Duval county, going Westbound on I-10 ramp To Chaffee Rd with Off-ramp closed Right lane blocked Last updated 11/22/2010
11/22/2010 17:18:24 COMMENT (Operator) Sergent in charge - Joel Johnson  11/22/2010 17:22:29 OWNER jwilcox  11/22/2010 17:23:31 EMAIL :Crash::Duval I-10 Westbound rampTo Exit 351 Chaffee Rd:1 Right Lane (of 2 Lanes) Blocked, Exit Ramp Blocked, Right Shoulder  Blocked:: TMC Operations  11/22/2010 17:23:34 PUBLISH Crash in Duval county, going Westbound on I-10 rampTo Chaffee Rd with Off-ramp closed Right lane blocked Last updated 11/22/2010  17:22:29	14 mana 4 - 1 - 1 - 1 - 1	OWNED	
11/22/2010 17:23:31 EMAIL ; Crash::Duval I-10 Westbound rampTo Exit 351 Chaffee Rd:1 Right Lane (of 2 Lanes) Blocked, Exit Ramp Blocked, Right Shoulder Blocked:: TMC Operations Crash in Duval county, going Westbound on I-10 rampTo Chaffee Rd with Off-ramp closed Right lane blocked Last updated 11/22/2010 17:22:29	\$170,017 (\$20,000 \$20,		
11/22/2010 17:23:31 EMAIL :Crash::Duval I-10 Westbound rampTo Exit 351 Chaffee Rd:1 Right Lane (of 2 Lanes) Blocked, Exit Ramp Blocked, Right Shoulder Blocked:: TMC Operations 11/22/2010 17:23:34 PUBLISH Crash in Duval county, going Westbound on I-10 rampTo Chaffee Rd with Off-ramp closed Right lane blocked Last updated 11/22/2010 17:22:29	A CONTRACTOR OF THE PROPERTY O		
11/22/2010 17:23:34 PUBLISH Crash in Duval county, going Westbound on I-10 rampTo Chaffee Rd with Off-ramp closed Right lane blocked Last updated 11/22/2010 17:22:29			:Crash::Duval I-10 Westbound rampTo Exit 351 Chaffee Rd:1 Right Lane (of 2 Lanes) Blocked, Exit Ramp Blocked, Right Shoulder
with Off-ramp closed Right lane blocked Last updated 11/22/2010 17:22:29		BURLEY	
11/22/2010 17:27:58 BLOCKAGE Closed.			with Off-ramp closed Right lane blocked Last updated 11/22/2010 17:22:29
	11/22/2010 17:27:58	BLOCKAGE	Closed.





Date	Туре	Description
11/22/2010 17:31:44	EMAIL	:Crash::Duval I-10 Westbound rampTo Exit 351 Chaffee Rd:1 Right
		Lane (of 2 Lanes) Blocked, Exit Ramp Blocked, Right Shoulder
		Blocked:: TMC Operations
11/22/2010 17:31:47	PUBLISH	Crash in Duval county, going Westbound on I-10 rampTo Chaffee Rd
		with Off-ramp closed All lanes blocked Last updated 11/22/2010
		17:28:07
11/22/2010 17:38:31	BLOCKAGE	Right Shoulder Blocked
11/22/2010 17:38:38	ATIS SEVERITY	minor
1122/2010 17:40:03	EMAIL	Crash: Duval I-10 Westbound rampTo Exit 351 Chaffee Rd:1 Right
		Lane (of 2 Lanes) Blocked, Exit Ramp Blocked, Right Shoulder
		fillocked: TMC Operations
11/22/2010 17:40:06	PUBLISH	Crash in Duval county, going Westbound on I-10 rampTo Chaffee Rd
		with Off-ramp right shoulder blocked Last updated 11/22/2010 17:38:38
11/22/2010 18:06:05	OWNER	rbratcher
11/22/2010 18:06:11	DEPARTED	D2 Road Rangers: 201
11/22/2010 18:10:44	OWNER	jwilcox
11/22/2010 18:11:32	EMAIL	:Crash::Duval I-10 Westbound rampTo Exit 351 Chaffee Rd:1 Right
		Lane (of 2 Lanes) Blocked, Exit Ramp Blocked, Right Shoulder
4440040040 40 44 05	DUDIANA	Blocked:: TMC Operations  Crash in Duval county, going Westbound on I-10 rampTo Chaffee Rd
11/22/2010 18:11:35	PUBLISH	with Off-ramp right shoulder blocked Last updated 11/22/2010 18:10:44
44/00/0040 40:43:04	EMAIL	:Crash::Duval I-10 Westbound rampTo Exit 351 Chaffee Rd:1 Right
11/22/2010 18:43:21	EWAIL	Lane (of 2 Lanes) Blocked, Exit Ramp Blocked, Right Shoulder
		Blocked:: TMC Operations
11/22/2010 18:43:24	PUBLISH	Crash in Duval county, going Westbound on I-10 rampTo Chaffee Rd
11/22/2010 10:43:24	FUDEISIT	with Off-ramp right shoulder blocked Last updated 11/22/2010 18:10:44
11/22/2010 19:40:58	OWNER	rbratcher
11/22/2010 19:41:09	UNPUBLISH	Removed event from FL-ATIS 511 system.
11/22/2010 19:41:13	BLOCKAGE	No lanes blocked.
11/22/2010 19:41:18	LAST DEPARTED	Fire Department
11/22/2010 19:41:19	LAST DEPARTED	Emergency Medical (EMS)
11/22/2010 19:41:19	LAST DEPARTED	JSO
11/22/2010 19:41:20	LAST DEPARTED	FHP
11/22/2010 19:41:24	STATUS	Closed
11/22/2010 19:41:28	UNPUBLISH	Removed event from FL-ATIS 511 system.





Event #: 60111	Event Type:	Crash		Report Date:	12/29/2010 13:23:33
Status:	Closed	County:	Duval	Organization:	FDOT TMC
Last Status Time:	12/29/2010 15:05:54 102	Road: Location:	SR-9A SB Dames Point Bridge	Notifier	FHP
Duration (mnt):				Agency:	
First Notified:	12/29/2010 13:23:33			Notifier	Dispatcher, FHP
Confirmed:	12/29/2010 13:30:10			Contact:	
First Closed:	12/29/2010 15:05:54	Rollover:	False	Conditions:	Dry, Clear, Daylight
Secondary to:		Fire:	False	CCTV ID:	
FHP Incident Number:	JRCC10CAD112530	HAZMAT:	False	CCTV Preset:	

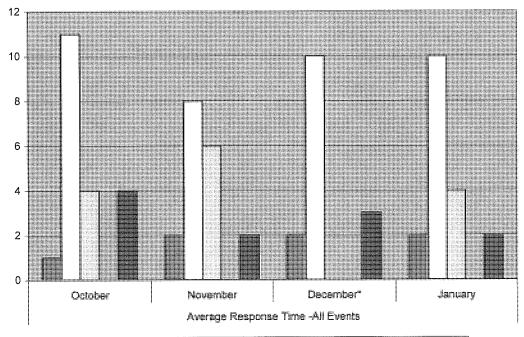
Injury: Contacts: Involved Vehicles

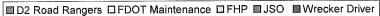
invoived venicles		
Date	Type	Description
12/29/2010 13:07:47	FHP	Alert received
12/29/2010 13:08:26	FHP ·	Update to alert received
12/29/2010 13:11:00	FHP	Update to alert received
12/29/2010 13:22:32	FHP	Update to alert received
12/29/2010 13:23:10	FHP	Update to alert received
12/29/2010 13:23:33	EVENT TYPE	Crash
12/29/2010 13:23:33	TMC NOTIFIED	FHP
12/29/2010 13:23:33	OWNER	jgilmour
12/29/2010 13:23:33	ATIS SEVERITY	minor
12/29/2010 13:23:33	STATUS	Unconfirmed
12/29/2010 13:23:47	LOCATION	Duval on SR-9A Northbound, At Dames Point Bridge
12/29/2010 13:23:48	FHP	Update to alert received
12/29/2010 13:23:52	BLOCKAGE	1 Center Lane (of 3 Lanes) Blocked
12/29/2010 13:23:52	BLOCKAGE	No lanes blocked.
12/29/2010 13:23:56	ATIS SEVERITY	major
12/29/2010 13:24:13	EMAIL	:Crash::Duval SR-9A Northbound At Dames Point:1 Center Lane (of 3
		Lanes) Blocked:: TMC Operations
12/29/2010 13:24:22	EMAIL	:Crash::Duval SR-9A Northbound At Dames Point:1 Center Lane (of 3
		Lanes) Blocked:: TMC Operations
12/29/2010 13:24:46	NOTIFIED	D2 Road Rangers: 207
12/29/2010 13:29:59	LOCATION	Duval on SR-9A Southbound, At Dames Point Bridge
12/29/2010 13:30:05	BLOCKAGE	1 Right Lane (of 3 Lanes) Blocked, Right Shoulder Blocked
12/29/2010 13:30:09	ARRIVED	D2 Road Rangers: 207
12/29/2010 13:30:10	STATUS	Active
12/29/2010 13:30:27	EMAIL	:Crash::Duval SR-9A Northbound At Dames Point:1 Center Lane (of 3
		Lanes) Blocked:: TMC Operations
12/29/2010 15:30/28	PUBLISH	Crash in Duval exenty, going Southbound on SR-9A at Dames Point
		Bridge with Right lane blocked Last updated 12/29/2010 13:30:10
12/29/2010 13:30:47	PUBLISH	Crash in Duval county, going Southbound on SR-9A at Dames Point
		Bridge with Right lane blocked Last updated 12/29/2010 13:30:10
12/29/2010 13:30:47	EMAIL	:Crash::Duval SR-9A Northbound At Dames Point:1 Center Lane (of 3
		Lanes) Blocked:: TMC Operations
12/29/2010 14:07:17	OWNER	dking
12/29/2010 14:09:05	FHP	FHP Alert Associated to event

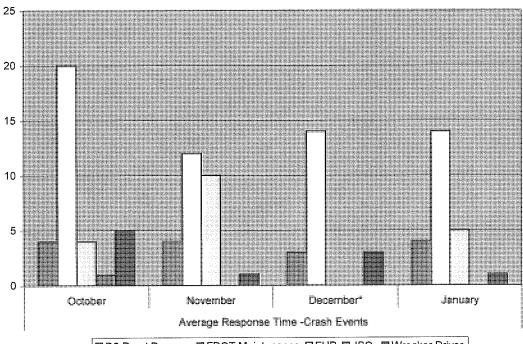




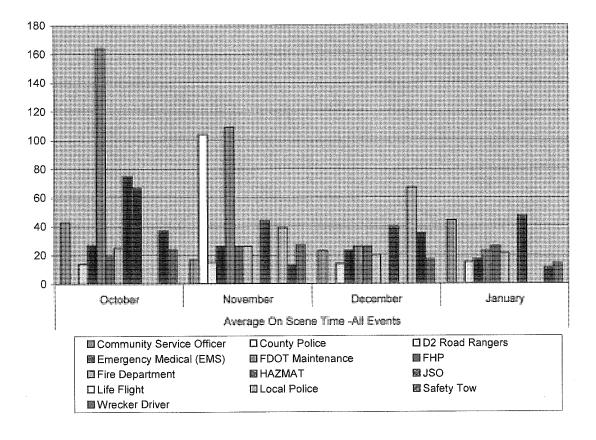
Date	Type	Description
12/29/2010 14:09:05	COMMENT	(Data) FHP Incident reported:
		FHP ID: JRCC10CAD112530
		County: duval
		Status: Update
		Source: JRCC
		FHP Event Type: accidentsAndIncidents
		Location: DAMES POINT BRIDGE at I295 NORTH BOUND
	•	Author: GFT566-CAD
		Remarks: middle lane blocked
		Urgency: 10
		Desc: serious accident
		Start time: 12/29/2010 13:06:40
		Update time: 12/29/2010 13:22:54
		Trooper Arrival time: 12/29/2010 13:22:44
		Trooper Dispatch time: 12/29/2010 13:10:42
12/29/2010 14:17:17	BLOCKAGE	2 Right Lanes (of 3 Lanes) Blocked, Right Shoulder Blocked
12/29/2010 14:17:39	EMAIL	:Crash::Duval SR-9A Southbound At Dames Point:2 Right Lanes (of 3
		Lanes) Blocked, Right Shoulder Blocked:: TMC Operations
12/29/2010 14:17:40	PUBLISH	Crash in Duval county, going Southbound on SR-9A at Dames Point
		Bridge with 2 Right lanes blocked Last updated 12/29/2010 14:17:23
12/29/2010 14:18:11	FIRST ARRIVED	FHP
12/29/2010 15:04:45	OWNER	igilmour
12/29/2010 15:04:51	UNPUBLISH	Removed event from FL-ATIS 511 system.
12/29/2010 15:04:56	LAST DEPARTED	FHP
12/29/2010 15:05:12	BLOCKAGE	No lanes blocked.
12/29/2010 15:05:20	BLOCKAGE	No lanes blocked.
12/29/2010 15:05:26	BLOCKAGE	No lanes blocked.
12/29/2010 15:05:31	ACTIVITY	D2 Road Rangers: 207 Assist Law Enforcement
12/29/2010 15:05:34	ACTIVITY	D2 Road Rangers: 207 MOT
12/29/2010 15:05:42	ACTIVITY	D2 Road Rangers: 207 Deploy Cones
12/29/2010 15:05:47	ACTIVITY	D2 Road Rangers: 207 Vehicle Message Board
12/29/2010 15:05:49	DEPARTED	D2 Road Rangers: 207
12/29/2010 15:05:54	STATUS	Closed
12/29/2010 15:05:54	UNPUBLISH	Removed event from FL-ATIS 511 system.
12/29/2010 15:05:54	ATIS SEVERITY	minor .
12/23/2010 19:35:59	COMMENT	(Data) FHP Incident reported:
		FHP ID: JRCC10CAD112530
		County: duval
		Status: Update
		Source: JRCC
		FHP Event Type: accidentsAndincidents
		Location: DAMES POINT BRIDGE at 1295 NORTH BOUND
		Author: GFT598-CAD
		Remarks: middle lane blocked
		Urganoy, 10
		Descriserious accident
		Start time: 12/29/2010 15:05:40
		Update time: 12/29/2010 13:22:54
		Trooper Arrival time: 12/29/2010 13:22:44
		Trooper Dispatch time: 12/29/2010 13:10.42
		End time: 12/29/2010 15:38:59
12/29/2010 15:38:59	FHP	FHP closed incident
12/29/2010 15:42:43	FHP	FHP Alert Acknowledged
honour services and the services of the servic		

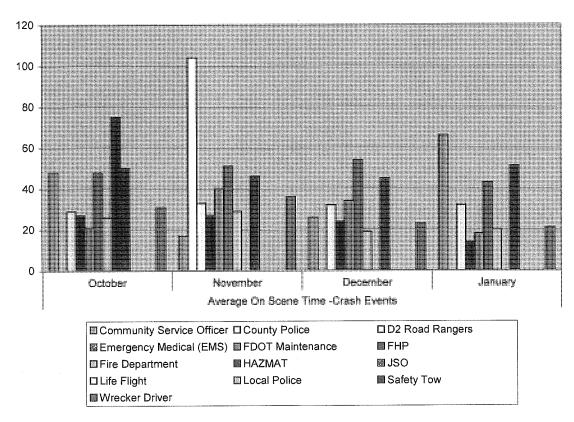






■ D2 Road Rangers □ FDOT Maintenance □ FHP ■ JSO ■ Wrecker Driver





DATE	UNIT	INCIDENT	LOCATION	LENGTH OF CLOSURE	DEATHS	90 MIN GOAL MET
	JACKSONVILLE	ACCIDENT	I-95 S.B. @ 8TH ST. LEFT & CENTER LANES BLOCKED DUE TO A CRASH INVOLVING A JSO OFFICER.	1.75 HOURS	0	NO
11/17/2010	FHP	ACCIDENT	C.R. 123 @ U.S. 90 IN BAKER CO. DRIVER ON C.R. 123 RAN THE STOP SIGN AT U.S. 90 & HIT ANOTHER VEHICLE BROAD SIDE.	UNK	-2	UNK
11/17/2010	FHP	ACCIDENT	BLANDING BLVD @ JEFFERSON AVE. CLAY CO. DRIVER TURNED LEFT INTO THE PATH OF ANOTHER VEHICLE.	UNK	0	UNK
11/18/2010	FHP	ACCIDENT	U.S. 17 N.B. NEAR EWERS RD. DRIVER TURNED LEFT INTO THE PATH OF ANOTHER VEHICLE.	UNK .	0	UNK
11/18/2010	FHP	ACCIDENT	A1A @ OCEAN FRONT BLVD. ST. JOHNS CO. N.B. DRIVER RAN THE RED LIGHT & STRUCK A MOPED CYCLE.	UNK	0	UNK
11/18/2010	FHP	ACCIDENT	U.S. 90 @ N.E. MONTROSE AVE. COLUMBIA CO. DRIVER ON MONTROSE AVE PULLED OUT ONTO U.S. 90 IN FRONT OF ANOTHER VEHICLE.	UNK	0	UNK
11/18/2010	FHP	ACCIDENT	S.R. 121 N.B. 2 MI S OF MACCLENNY. N.B. DRIVER DRIFTED ACROSS CENTER LINE & STRUCK S.B VEHICLE HEAD ON.	UNK	0	UNK
	JACKSONVILLE	ACCIDENT	I-295 S.B. @ COLLINS RD. RIGHT 2 LANES BLOCKED FOR INVESTIGATING A SEMI CRASH. CRASH IN TREES. 150 GAL DIESEL SPILL.	UNK	1	UNK
	JACKSONVILLE	MAINTENANCE	NORMANDY BLVD NEAR LANE AVE. RIGHT E.B. LANE OF NORMANDY BLVD IS CLOSED WHILE REPAIRS ARE BEING MADE.	4 DAYS	N/A	N/A
11/20/2010	FHP	ACCIDENT	U.S. 301 1 MI N OF C.R. 1474. N.B. DRIVER CROSSED THE MEDIAN & STRUCK AN ALACHUA CO. DEPUTY'S VEHICLE.	UNK	0	UNK
11/20/2010	FHP	ACCIDENT	S.R. 134 @ HARLOW BLVD. DUVAL CO. 2 PEDESTRIANS WALKED INTO THE PATH OF AN E.B. VEHICLE.	·UNK	2	UNK
	JACKSONVILLE	ACCIDENT	I-10 W.B. NEAR EXIT 351, CHAFFEE RD. RIGHT W.B. LANE IS BLOCKED DUE TO A SEMI TRUCK CRASHING INTO A LIGHT POLE. DIESEL SPILL.	8.25 HOURS	0	NO
11/23/2010	FHP	ACCIDENT	S.R. 121 N OF BAKER/UNION CO. LINE. S.B. PICK UP TRUCK DRIVER RAN OFF OF ROAD, OVERCORRECTED & HIT A N.B. SEMI TRUCK HEAD ON.	UNK	1	UNK
11/23/2010	FHP	ACCIDENT	I-95 S.B. @ S.R. 206 EXIT RAMP. DRIVER OF A U-HAUL TRUCK PULLED OFF OF RAMP WHEN THE TRUCK CAUGHT ON FIRE.	UNK	0	UNK
11/24/2010	FHP	ACCIDENT	S.R. 121 2 MI N OF LAKE BUTLER. DRIVER TURNED LEFT IN FRONT OF ANOTHER VEHICLE.	UNK	0	UNK
11/25/2010	FHP	ACCIDENT	I-95 S.B. 3 MI S OF S.R. 206 VEHICLE BLEW A FRONT TIRE CAUSING IT TO CRASH INTO OTHER VEHICLES & ACROSS THE MEDIAN GUARDRAIL.	UNK	1	UNK
12/1/2010	FHP	ACCIDENT	HECHSHER DRIVE E OF RIVERCREST. E.B. DRIVER PASSING ON DOUBLE YELLOW LINES STRUCK W.B. VEHICLE.	UNK	0	UNK
12/2/2010	JACKSONVILLE	ACCIDENT	U.S. 17 S.B. @ TIMUQUANA. 2 RIGHT HAND S.B. LANES CLOSED DUE TO A CRASH OF A JTA BUS AND A PASSENGER VEHICLE.	2.25 HOURS	1	NO
12/10/2010	JACKSONVILLE	ACCIDENT	U.S. 17 S.B @ TIMUQUANA RD IS CLOSED DUE TO A CRASH BETWEEN A JTA BUS AND A PASSENGER VEHICLE.	UNK	UNK	UNK
12/10/2010	JACKSONVILLE	LAW ENFORCEMENT	SHAVE BRIDGE - S.R. 200 OVER THE AMELIA RIVER IN FERNANDINA CLOSED WHILE LAW ENFORCEMENT INVESTIGATED A SUSPICIOIUS OBJECT.	.50 HOURS	N/A	YES
12/10/2010	JACKSONVILLE	MAINTENANCE	COAST GUARD REPORTED THE LIGHTS ON THE JTB @ ICW BRIDGE & ON THE S.R. 116 @ ICW BRIDGE WERE NOT WORKING. IT WAS A JEA ISSUE	N/A	N/A	N/A
12/12/2010	FHP	ACCIDENT	S.R. 9A S.B. @ MERRILL RD EXIT RAMP. DRIVER FAILED TO SLOW FOR RAMP, ROLLED SEVERAL TIMES, PARTIALLY EJECTING DRIVER.	UNK	1 1	UNK
12/14/2010	JACKSONVILLE	ACCIDENT	I-295 S.B. NEAR NORMANDY. ALL S.B. LANES ARE CLOSED DUE TO A MULTI-VEHICLE CRASH.	1 HOUR	0	YES
12/16/2010	FHP	ACCIDENT	U.S. 1 @ RATLIFF RD IN NASSAU CO. N.B. DRIVER TURNED LEFT INTO THE PATH OF A S.B. VEHICLE.	UNK	0	UNK
12/16/2010	JACKSONVILLE	MAINTENANCE	U.S. 301 E.B. @ R.R. TRACKS NEAR YULEE. E.B. CENTER LANE CLOSED DUE TO R.R. TRACK STICKING UP INTO ROADWAY. REPAIRS BEING MADE	5 HOURS	N/A	N/A
12/16/2010	SWP	ACCIDENT	TIMUQUANA RD @ ROOSEVELT BLVD. AMTRAK AUTO TRAIN STRUCK A CAR ON THE TRACKS.	UNK	UNK	UNK
12/17/2010	FHP	ACCIDENT	I-295 S.B. EXIT TO U.S. 17 DRIVER WAITING TOO LONG TO DECIDE TO EXIT ENTERED THE RAMP TOO FAST HIT THE GUARDRAIL & OVERTURNED	UNK	0	UNK
12/21/2010	FHP	ACCIDENT	S.R. 26 E.B. @ C.R. 307 IN GILCHRIST CO. DRIVER RAN INTO THE REAR OF A VEHICLE STOPPED TO MAKE A LEFT TURN.	UNK	0	UNK
12/21/2010	JACKSONVILLE	ACCIDENT	I-95 S.B. NEAR OLD ST. AUGUSTINE RD. LEFT & CENTER LANES CLOSED DUE TO A MULTI-CAR CRASH.	1 HOUR	0	YES
12/21/2010	JACKSONVILLE	ACCIDENT	S.R. 134, W.B. @ NEW WORLD AVE. W.B. LANES CLOSED. DRIVER FLEEING LAW ENFORCEMENT OVERTURNED EJECTING THE DRIVER.	4 HOURS	1	NO
12/22/2010	FHP	ACCIDENT	I-10 W.B. 1/4 MI W OF C.R. 123 IN BAKER CO. SINGLE VEHICLE CRASH. DRIVER CROSSED MEDIAN & CRASHED INTO TREES.	UNK	1	UNK
12/22/2010	FHP	ACCIDENT	U.S. 1 N.B. @ ARAPAHO AVE IN ST. JOHNS CO. PEDESTRIAN HIT BY A VEHICLE. DRIVER DID NOT STOP. 2ND VEHICLE RAN OVER PEDESTRIAN	UNK	0	UNK
12/22/2010	JACKSONVILLE	ACCIDENT	I-95 S.B. N OF U.S. 17 IN NASSAU CO. S.B. LANES CLOSED DUE TO A CRASH BETWEEN A PICK UP AND A SEMI CAR CARRIER.	1 HOUR	0	YES
12/25/2010	FHP	ACCIDENT	I-10 W.B. RAMP TO I-295 S.B. DRIVER OF A MOTORCYCLE DROVE TOO FAST ON THE RAMP & CRASHED INTO THE GUARD RAIL.	UNK	1	UNK
12/25/2010	JACKSONVILLE	ACCIDENT	I-95 N.B. @ MLK RAMP. N.B. LANES & RAMP ARE CLOSED DUE TO A 6 CAR CRASH.	1.50 HOURS	0	YES
12/26/2010	FHP	ACCIDENT	U.S. 17 @ PALMETTO BLUFF RD. PUTNAM CO. VEHICLE STRUCK A BICYCLIST. BICYCLE HAD NO LIGHTS.	UNK	0	UNK
12/27/2010	JACKSONVILLE	ACCIDENT	I-10 E.B. @ CHAFFEE RD. LEFT LANE CLOSED DUE TO A VEHICLE CRASHING IN THE CONSTR. ZONE DUE TO ICE ON THE ROAD.	2 HOURS	0	NO
12/28/2010	FHP	ACCIDENT	I-10 W.B. @ MM 317 IN BAKER CO. SINGLE VEHICLE CRASH. SEMI TRUCK RAN OFF ROADWAY & CRASHED INTO THE TREES.	UNK	0	UNK
12/28/2010	JACKSONVILLE	ACCIDENT	I-95 N.B 1/2 MI S OF PHILLIPS HWY. DRIVER RAN OFF ROAD, OVERCORRECTED & OVERTURNED EJECTING THE DRIVER.	4.25 HOURS	1	NO
	JACKSONVILLE	ACCIDENT	SAN JOSE BLVD @ UNIV BLVD. N.B. LANES CLOSED DUE TO A MULTI VEHICLE CRASH.	1.25 HOURS	0	YES
	JACKSONVILLE	ACCIDENT	I-295 N.B. @ DAMES POINT BRIDGE. N.B. LANES ARE CLOSED DUE TO A CRASH ON THE BRIDGE	1.75 HOURS	0	NO
12/30/2010	FHP	ACCIDENT	S.R. 9A @ SOUTHSIDE CONNECTOR. 2 VEHICLES COLLIDE IN THE S.B. LANES, CROSS THE MEDIAN INTO N.B. LANES. 1 VEHICLE OVERTURNED.	UNK	0	UNK
12/30/2010	JACKSONVILLE	ACCIDENT	I-10 W.B. NEAR NASSAU CO LINE. W.B. LANES CLOSED NEAR BALDWIN DUE TO A MULTI VEHICLE CRASH.	1 HOUR	1 1	YES
1/1/2011	FHP	ACCIDENT	S.R. 9A N.B. S OF BAYMEADOWS. DRIVER RAN OFF OF ROADWAY, OVERCORRECTED AND OVERTURNED.	UNK	0	UNK
1/1/2011	FHP	ACCIDENT	S.R. 228 W.B. IN DUVAL CO. W.B. DRIVER DRIFTED OVER CENTER LINE & STRUCK AN E.B. VEHICLE.	UNK	0	UNK
1/2/2011	FHP	ACCIDENT	U.S. 1 S.B. N OF VENETIAN BLVD. ST. JOHNS CO. DRIVER STRUCK A PEDESTRIAN WALKING IN THE TRAVEL LANE.	UNK	1 1	UNK
1/2/2011	FHP	ACCIDENT	U.S. 1 S.B. @ SHORE DRIVE, ST. JOHNS CO. 2 S.B. VEHICLES COLLIDE WHILE BOTH DRIVERS WERE USING CELL PHONES.	UNK	0	UNK
1/5/2011	BRIDGE	ACCIDENT	MAIN STREET BRIDGE IS CLOSED IN BOTH DIRECTIONS DUE TO A SINGLE VEHICLE CRASH ON THE BRIDGE.	1 HOUR	0	YES
1/6/2011	JACKSONVILLE	ACCIDENT	I-295 N.B. @ TROUT RIVER BRIDGE. LEFT LANE IS BLOCKED DUE TO A SEMI TRUCK CRASH.	4 HOURS	0	NO
1/7/2011	FHP	ACCIDENT	U.S. 301 @ TRAIL ST. IN STARKE. DRIVER ENTERED 301 FROM A PRIVATE DRIVE & PULLED INTO THE PATH OF A SEMI TRUCK.	UNK	0	UNK
1/7/2011	FHP	ACCIDENT	PHILLIPS HWY N.B. NEAR RACE TRACK ROAD. DRIVER STRUCK THE REAR OF A JSO CAR WITH LIGHTS ACTIVATED WORKING A PREVIOUS CRASH	UNK	0	UNK
1/10/2011	BRIDGE	ACCIDENT	MAIN STREET BRIDGE - JAX IS CLOSED DUE TO A VEHICLE CRASH ON THE BRIDGE. BRIDGE STRUCTURE WAS NOT IMPACTED.	1 HOUR	0	YES
1/12/2011	FHP	ACCIDENT	U.S. 1 IN ST. JOHNS CO. CAR RAN INTO THE REAR OF A BOX TRUCK.	UNK	0	UNK
1/12/2011	JACKSONVILLE	ACCIDENT	S.R. 9A NEAR PHILLIPS HWY. ALL S.B. LANES ARE CLOSED DUE TO A MULTI-VEHICLE CRASH.	1.50 HOURS	0	YES
1/12/2011	JACKSONVILLE	ACCIDENT	U.S. 1 @ CHURCH RD. NASSAU CO. CRASH HAS LANES IN BOTH DIRECTIONS CLOSED.	1.50 HOURS	1	YES